





















JOIN UNIQUE LOCAL BUSINESSES AND RESTAURANTS IN

SLABTOWN





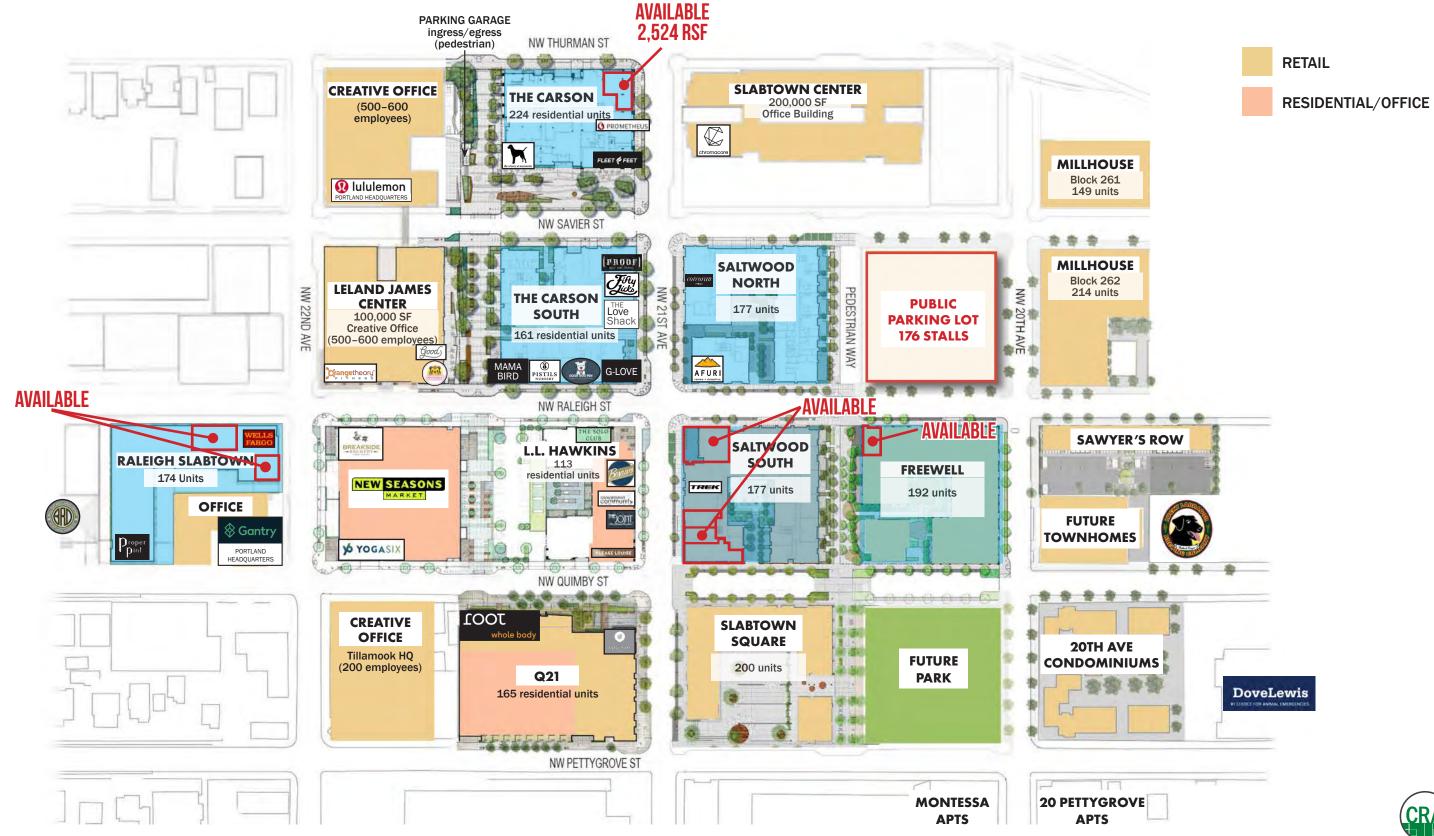


FOR LEASE > IN THE HEART OF SLABTOWN

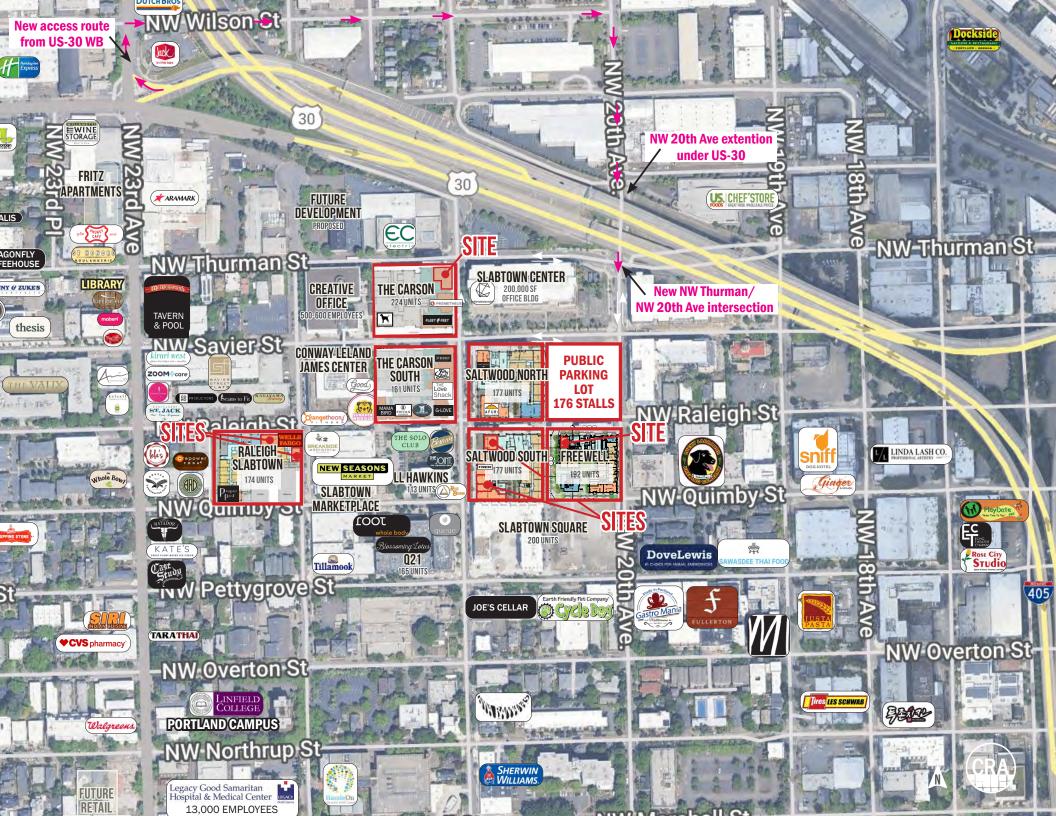
Slabtown has more than 1,000 new residential units, more than 500,000 SF of office space, approx. 40,000 SF of retail and is anchored by New Seasons Market.

SALTWOOD	Between NW Savier Street & Quimby on NW 21st Avenue	1,087 RSF - 5,280 RSF
RALEIGH SLABTOWN	NW 22nd Ave & NW Raleigh Street	763 RSF - 2,015 RSF
THE CARSON	NW 21st Avenue & NW Savier Street	2,524 RSF
FREEWELL	NW Raleigh Street & NW 20th Street	1,051 SF









SALTWOOD





HIGHLIGHTS

- Project features 354 high end apartments in two buildings (Saltwood North & Saltwood South) above ground floor retail.
- First generation spaces available in Saltwood North & South.
- One 2nd generation retail/restaurant space with a type 1 hood, grease interceptor and large exclusive outdoor patio.
- Neighboring tenants include: New Seasons Market, Wells Fargo, Root Whole Body, Orange Theory, Good Coffee, Breakside Brewery, Afuri and Trek, among others.
- Available now!

AVAILABLE SPACE

Saltwood South:

1580 NW 21st Ave: 2,924 RSF

Retail Suites 166, 168, 170: 1.091, 1.034, 3,155 RSF

(combined to 5,280 RSF)

TRAFFIC COUNTS

NW 21st Ave @ **Raleigh Street** » 4,572 ADT ('22)

RENTAL RATE

Please call for details



SALTWOOD

SALTWOOD NORTH



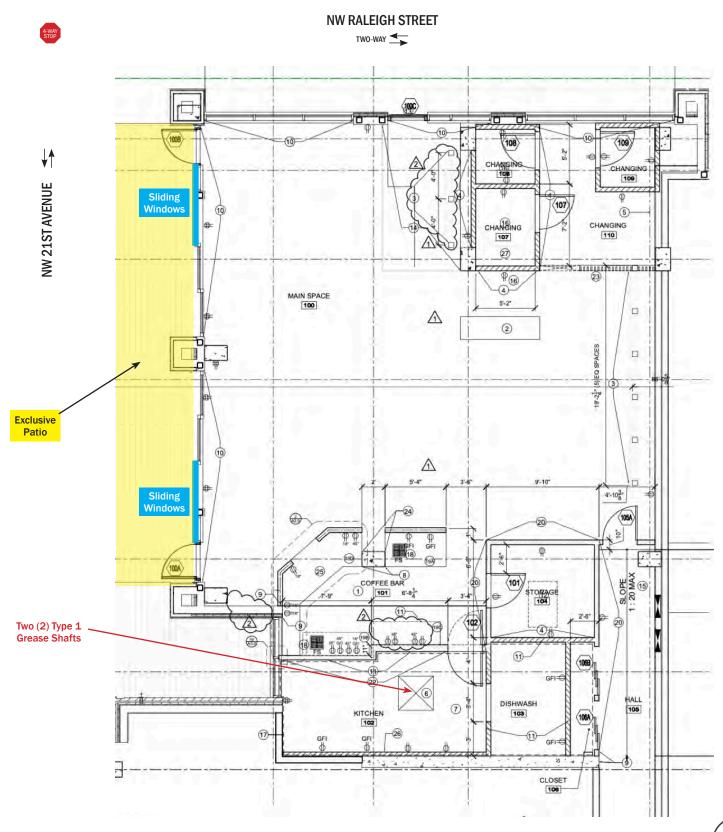
SALTWOOD SOUTH

NW 21ST AVENUE





SALTWOOD SOUTH



RALEIGH SLABTOWN







AVAILABLE SPACE

Raleigh:

Retail Suites 140A & 140B: 1,252 RSF and 763 RSF

(combined to 2,015 RSF)

Retail Suite 140D: 1,292 RSF

HIGHLIGHTS

- Project features 8,053 RSF of street level retail, shadow anchored by New Seasons Market and 174 market-rate residential units above.
- Retail and restaurant opportunities with rare, exclusive outdoor space.
- Neighboring tenants include: New Seasons
 Market, Wells Fargo, Root Whole Body, Orange
 Theory, Good Coffee and Breakside Brewery
 among others. At The Carson: Mama Bird, G-Love,
 Pistils Nursery, Fleet Feet, Proof Portland, Fifty
 Licks, Good Dog PDX, Winery at Manzanita and
 The Love Shack.
- Available now!

RENTAL RATE

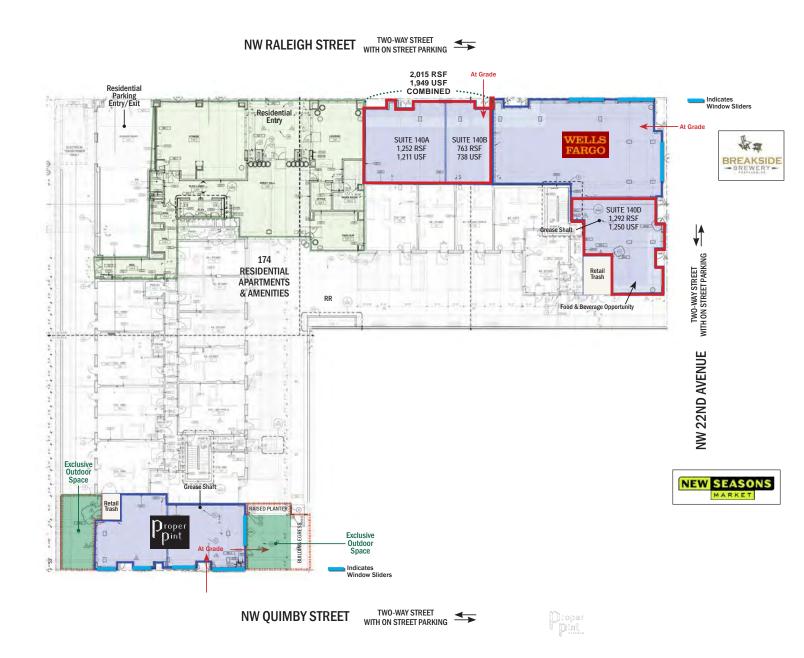
Please call for details

TRAFFIC COUNTS

NW Raleigh Street @ 23rd » 4,165 ADT ('21) NW 23rd @ Quimby Street » 11,035 ADT ('22)



RALEIGH SLABTOWN





CARSON





AVAILABLE SPACE

The Carson: 2,524 RSF

HIGHLIGHTS

- 385 residential units above approximately 20,000 SF of street level retail and shadow anchored by New Seasons Market.
- Prime retail/service/wellness/medical opportunity available.
- The Carson and the Carson South's neighboring tenants include: New Seasons Market, Wells Fargo, Root Whole Body, Orange Theory, Good Coffee and Breakside Brewery among others.
- Join Mama Bird, G-Love, Pistils Nursery, Fleet Feet, Proof Portland, Fifty Licks, Good Dog PDX, Winery at Manzanita and The Love Shack.
- Available now!

RENTAL RATE

Please call for details

TRAFFIC COUNTS

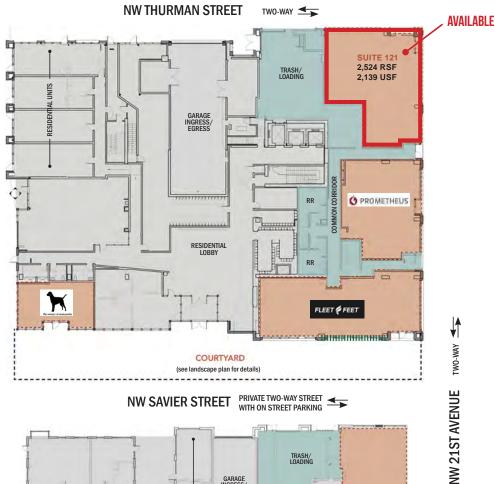
NW Vaughn Street @ 23rd » 14,467 ADT ('22)



CARSON

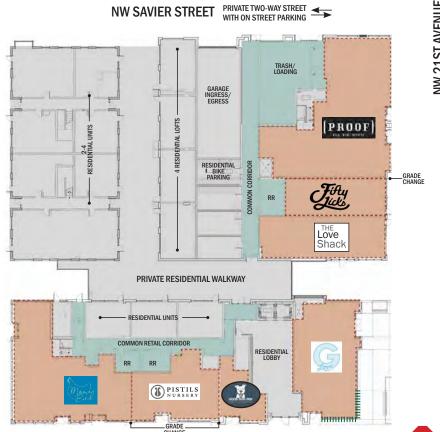
THE CARSON

PEDESTRIAN ACCESS WAY



THE CARSON SOUTH

PEDESTRIAN ACCESS WAY



FREEWELL





HIGHLIGHTS

- Freewell has one retail/office space available at street level, shadow anchored by New Seasons Market and 192 market-rate residential units above.
- A small private patio adjacent to the space at the pedway is available.
- Neighboring tenants include: New Seasons Market, Wells Fargo, Root Whole Body, Orange Theory, Good Coffee, Breakside Brewery, Afuri and Trek, among others.
- Available now!

AVAILABLE SPACE

1,051 SF

RENTAL RATE

Please call for details

TRAFFIC COUNTS

NW 21st Ave » 4,572 ADT ('22)



FREEWELL



NW QUIMBY STREET TWO-WAY







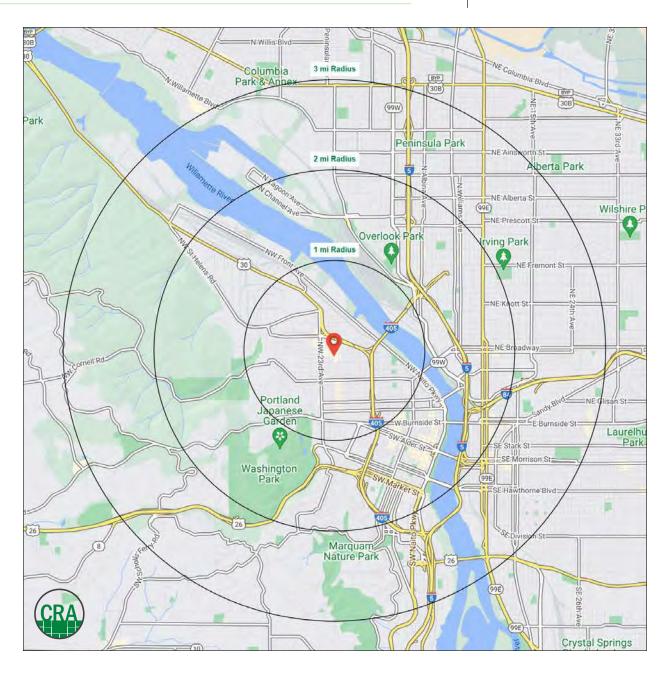
PRIME SLABTOWN RETAIL

DEMOGRAPHIC SUMMARY

PORTLAND, OR

Source: Regis – SitesUSA (2024)	1 MILE	2 MILE	3 MILE
Estimated Population 2024	35,077	85,171	163,589
Projected Population 2029	35,693	86,059	165,443
Average HH Income	\$137,434	\$122,411	\$134,905
Median Home Value	\$745,064	\$704,779	\$707,875
Median Age	35.2	35.0	36.4
Total Businesses	4,151	13,078	20,450
Daytime Demographics 16+	47,045	176,711	249,531

\$137,434
Average Household Income



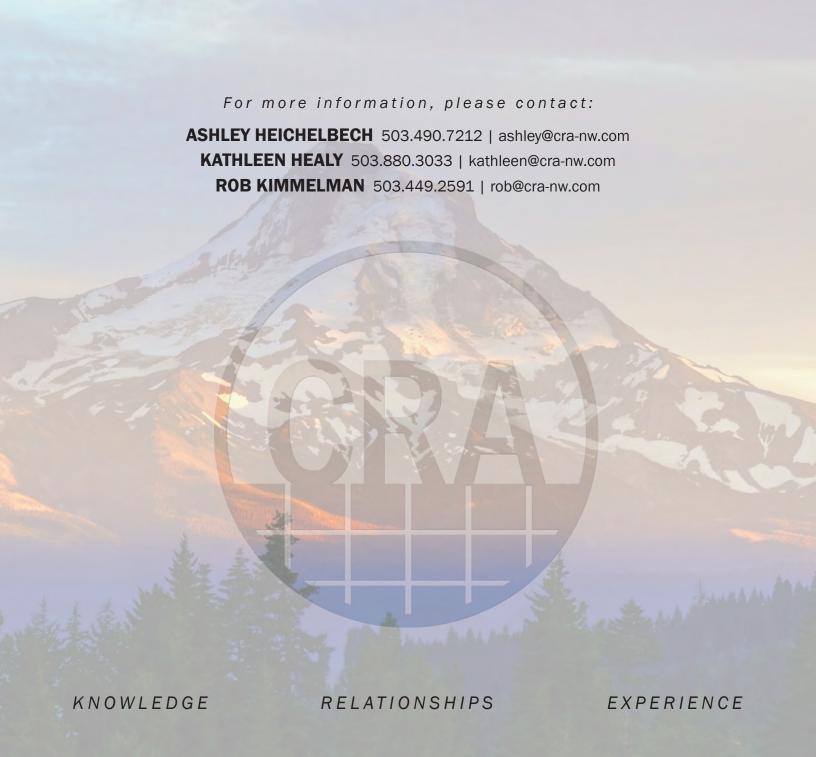
Summary Profile

2010-2020 Census, 2024 Estimates with 2029 Projections Calculated using Weighted Block Centroid from Block Groups



Lat/Lon: 45.5345/-122.6954

The Carson Slabtown	1 mi	2 mi	3 mi
	radius	radius	radius
Population			
2024 Estimated Population	35,077	85,171	163,589
2029 Projected Population	35,693	86,059	165,443
2020 Census Population	31,722	81,407	159,838
2010 Census Population	23,519	61,689	127,832
Projected Annual Growth 2024 to 2029	0.4%	0.2%	0.2%
Historical Annual Growth 2010 to 2024	3.5%	2.7%	2.0%
2024 Median Age	35.2	35.0	36.4
Households			
2024 Estimated Households	22,980	50,908	90,159
2029 Projected Households	23,775	52,208	92,418
2020 Census Households	20,599	47,154	84,598
2010 Census Households	15,221	34,692	65,814
Projected Annual Growth 2024 to 2029	0.7%	0.5%	0.5%
Historical Annual Growth 2010 to 2024	3.6%	3.3%	2.6%
Race and Ethnicity			
2024 Estimated White	72.9%	72.1%	72.3%
2024 Estimated Black or African American	5.9%	6.2%	6.0%
2024 Estimated Asian or Pacific Islander	7.1%	7.5%	8.0%
2024 Estimated American Indian or Native Alaskan	0.8%	0.9%	0.8%
2024 Estimated Other Races	13.3%	13.3%	12.8%
2024 Estimated Hispanic	13.7%	13.1%	12.6%
Income			
2024 Estimated Average Household Income	\$137,434	\$122,411	\$134,905
2024 Estimated Median Household Income	\$94,117	\$88,092	\$99,032
2024 Estimated Per Capita Income	\$90,348	\$73,851	\$74,823
Education (Age 25+)			
2024 Estimated Elementary (Grade Level 0 to 8)	1.1%	1.9%	1.5%
2024 Estimated Some High School (Grade Level 9 to 11)	1.1%	2.7%	2.1%
2024 Estimated High School Graduate	8.6%	11.7%	10.8%
2024 Estimated Some College	14.1%	15.2%	15.3%
2024 Estimated Associates Degree Only	4.3%	4.6%	5.0%
2024 Estimated Bachelors Degree Only	38.3%	35.1%	36.5%
2024 Estimated Graduate Degree	32.5%	28.8%	28.7%
Business			
2024 Estimated Total Businesses	4,151	13,078	20,450
2024 Estimated Total Employees	38,769	153,290	206,419
2024 Estimated Employee Population per Business	9.3	11.7	10.1
2024 Estimated Residential Population per Business	8.5	6.5	8.0





Licensed brokers in Oregon & Washington

